# The Hakai Institute:

Supporting community-based science in British Columbia with global frameworks for biological Essential Ocean Variables (EOVs)

Eric Peterson<sup>1</sup>, Ray Brunsting<sup>1</sup>, Luba Reshitnyk<sup>1</sup>, Rebecca Martone<sup>2,3</sup>, Markus Thompson<sup>1,2</sup>, Margot Hessing-Lewis<sup>1</sup>

<sup>1</sup>Hakai, <sup>2</sup>MaPP, <sup>3</sup>BC FLNRO

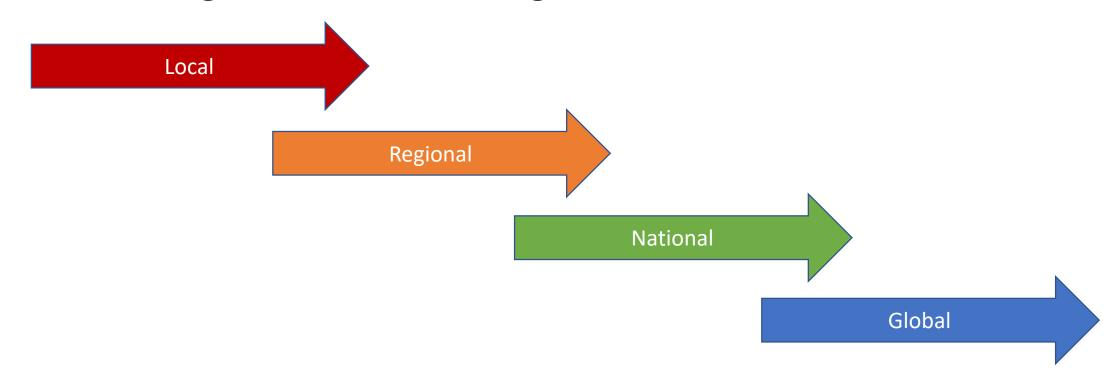






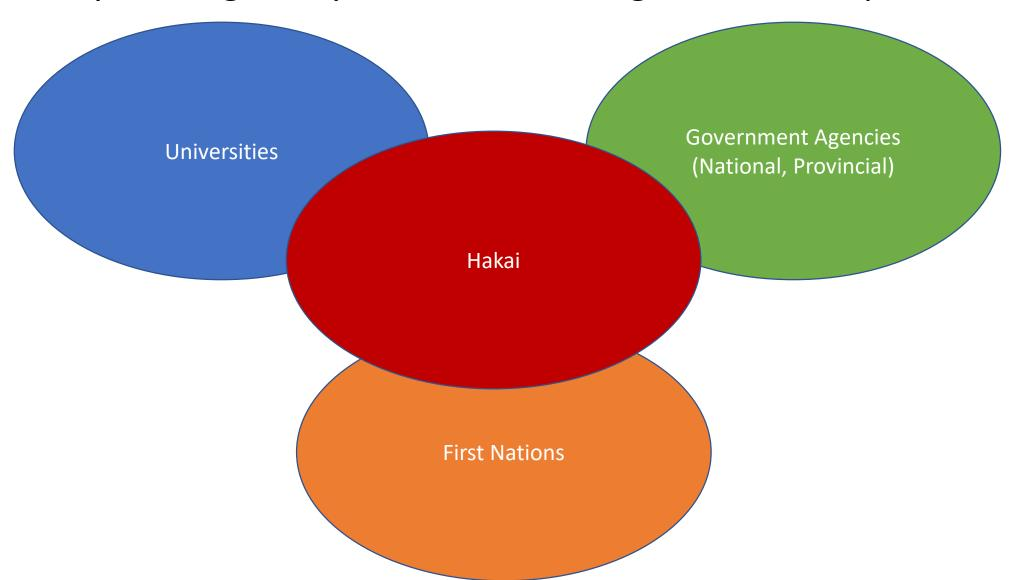
### Hakai Institute

- Independent science organization, based in British Columbia.
- Mission: coastal science = observation + experimentation.
- Our roots are in local long term, place-based research.
- Via partners & networks we are now active at all spatial scales: local, regional, national and global.



## Hakai Institute

Locally and regionally we convene a large network of partners.



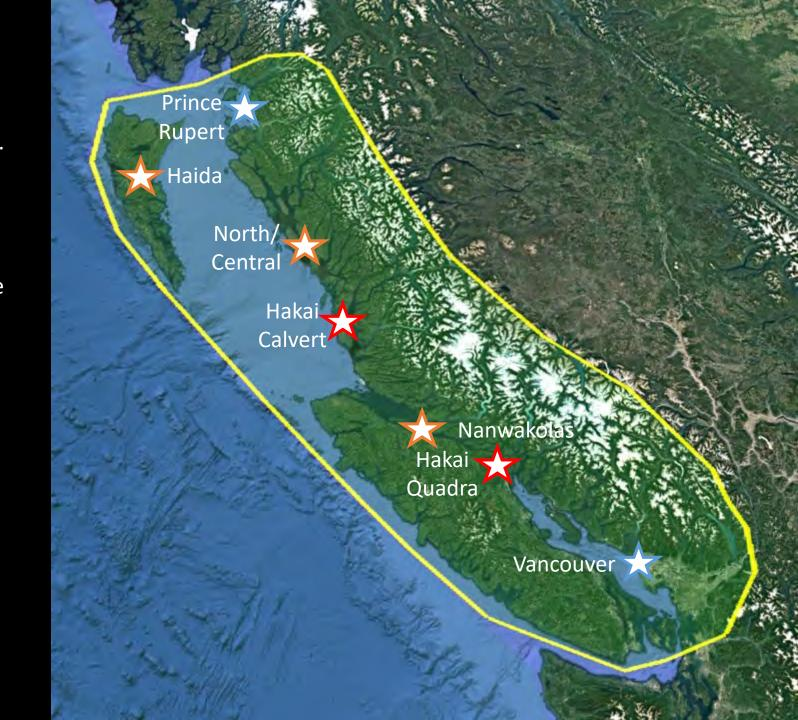
# Our Regional Context: BC's Coastal Margin

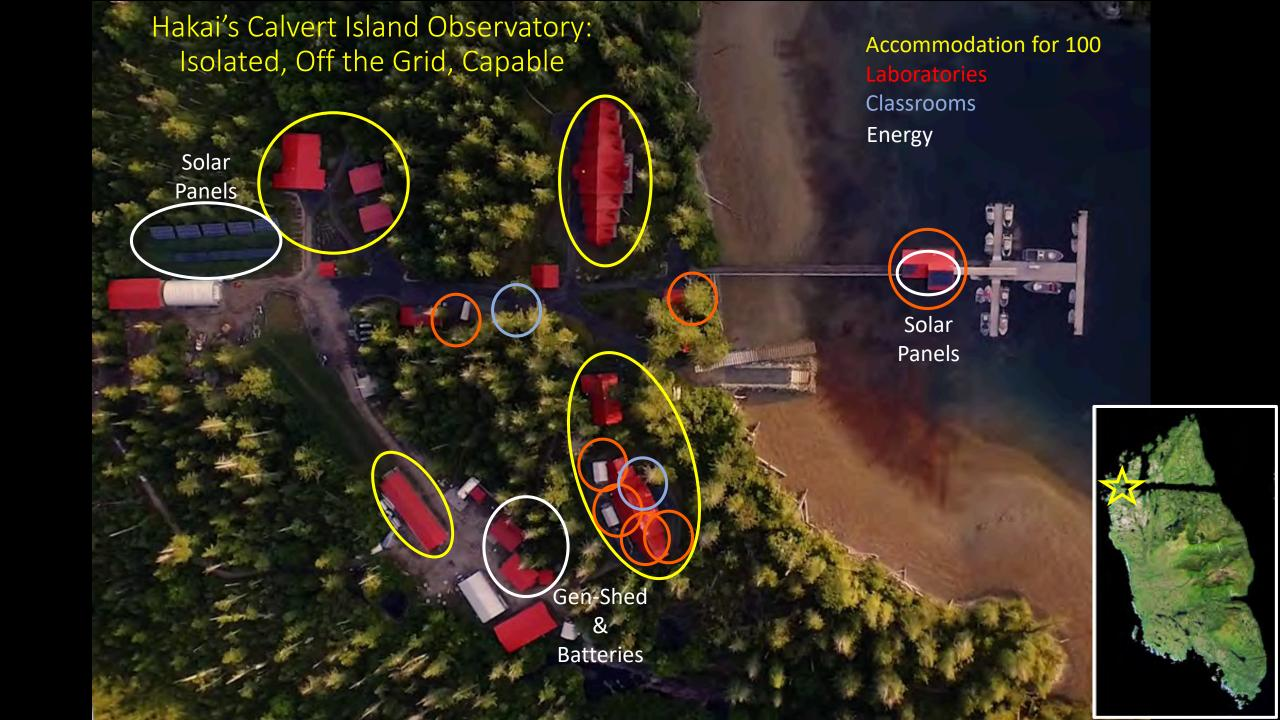
A large stretch of sparsely populated coastline.

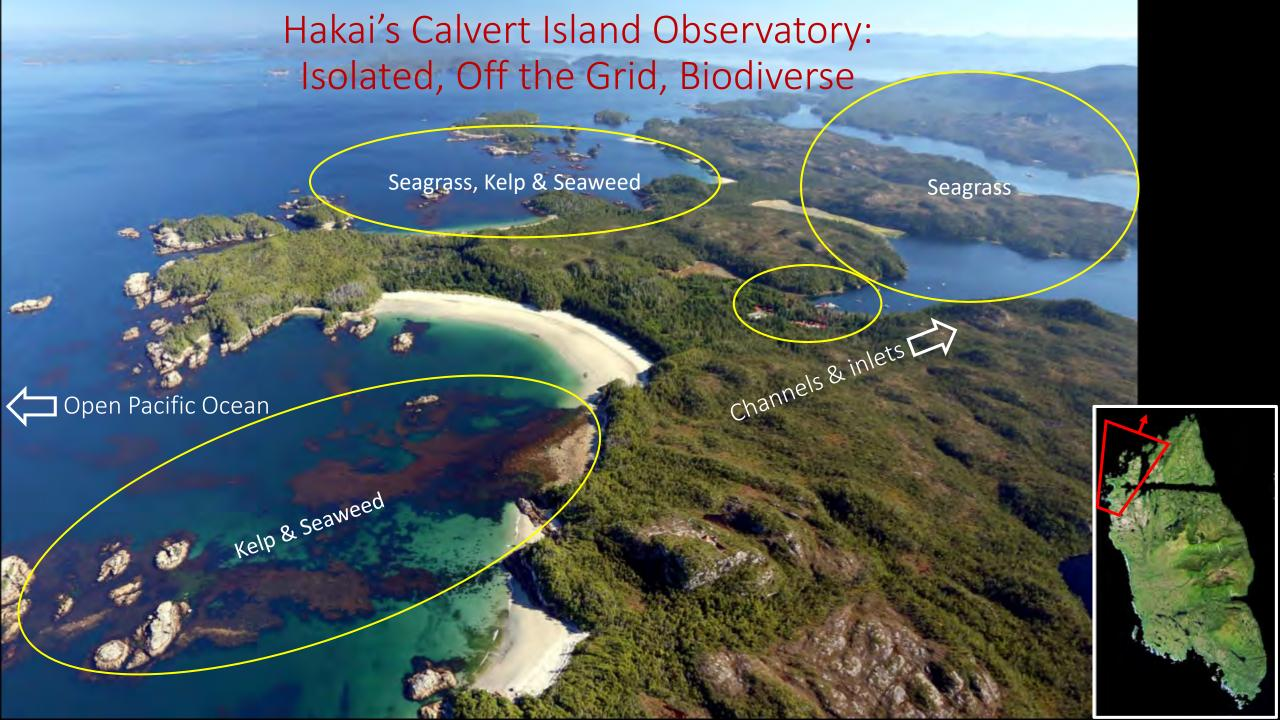
Hakai's two research stations are strategically placed for intensive local science.

But coverage of this vast coastline requires the participation of many capable partners, including First Nations, including:

- The Haida Nation.
- The North and Central Coast First Nations.
- The North Vancouver Island Nations (Nanwakolas).

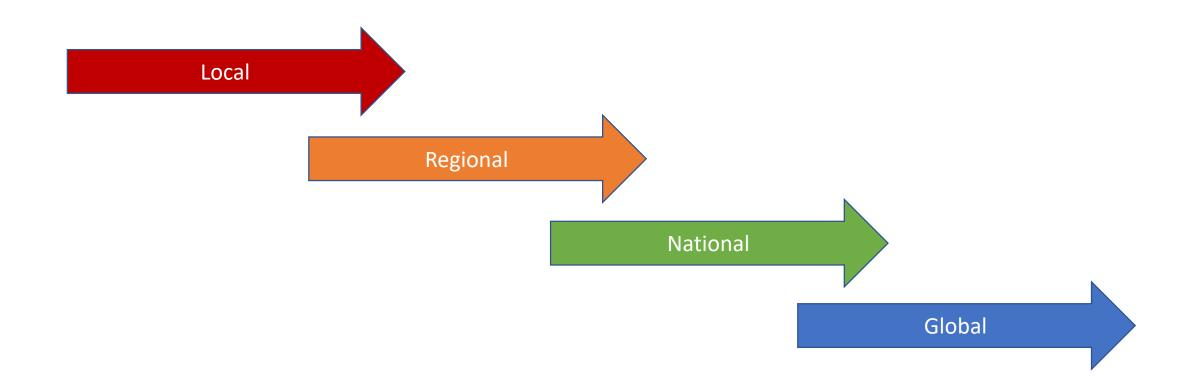


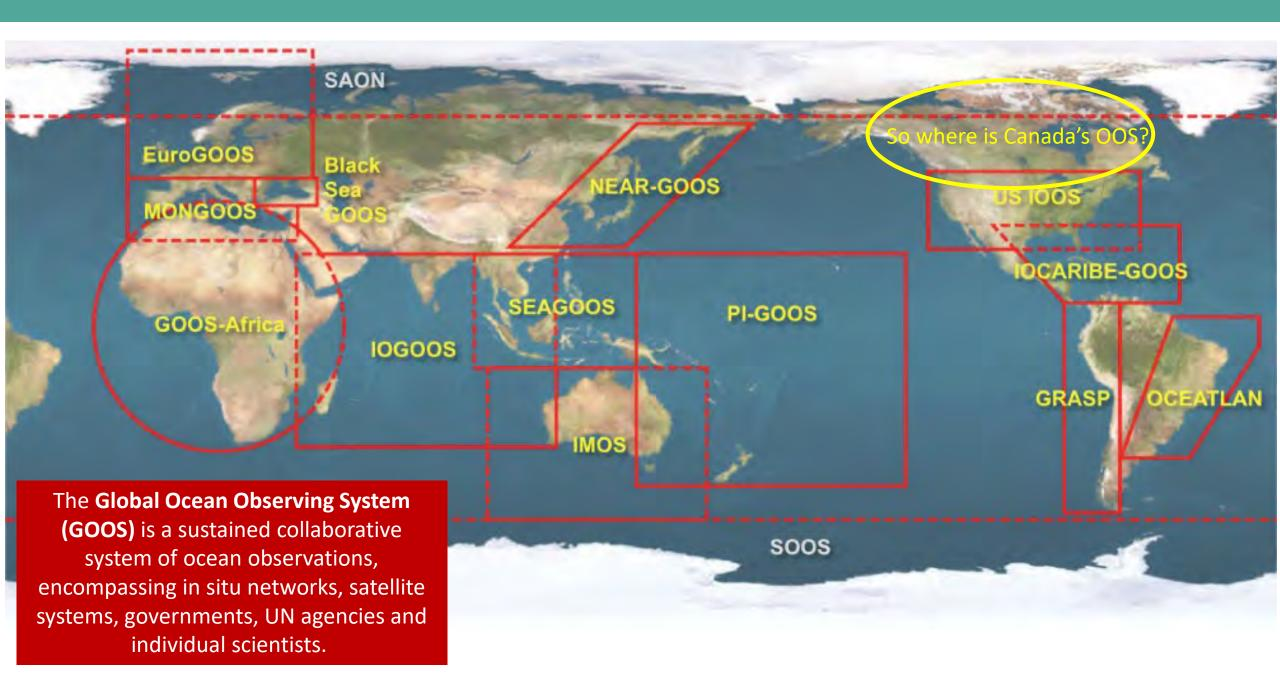




### Local & Global

- We are committed to our coast and our local partners.
- But we are also aware of our responsibilities as global citizens, particularly in the face of our shared climate crisis.



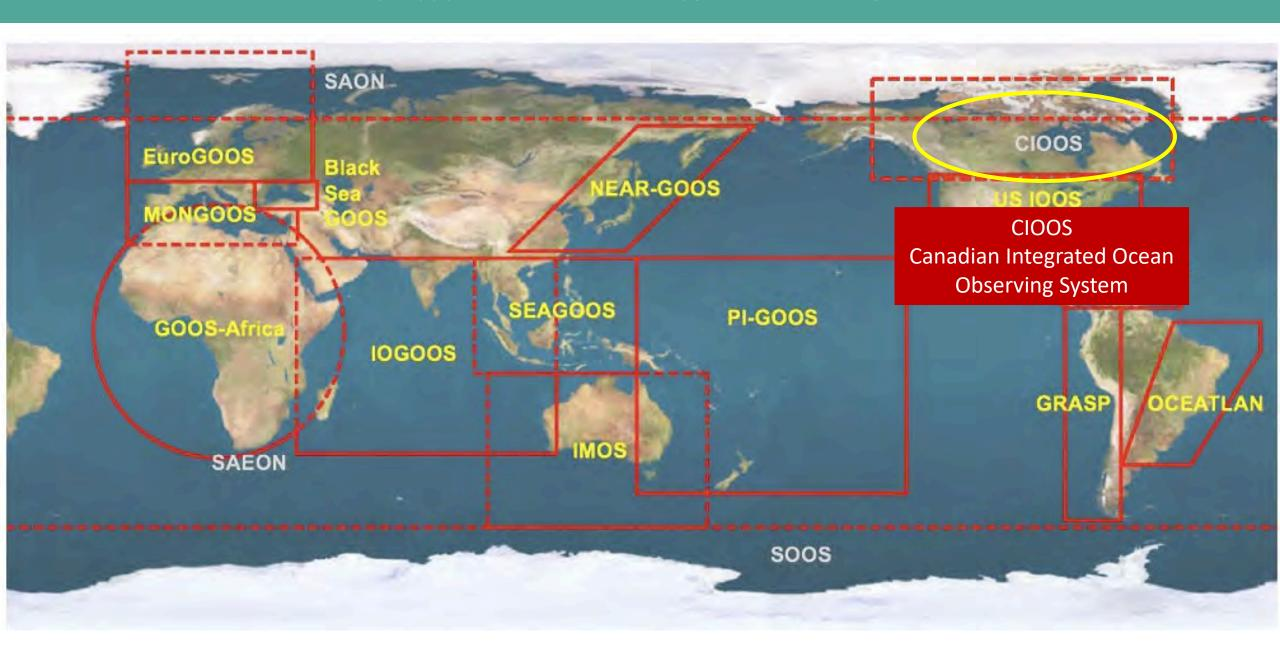


### GOOS (Prior to 2018)

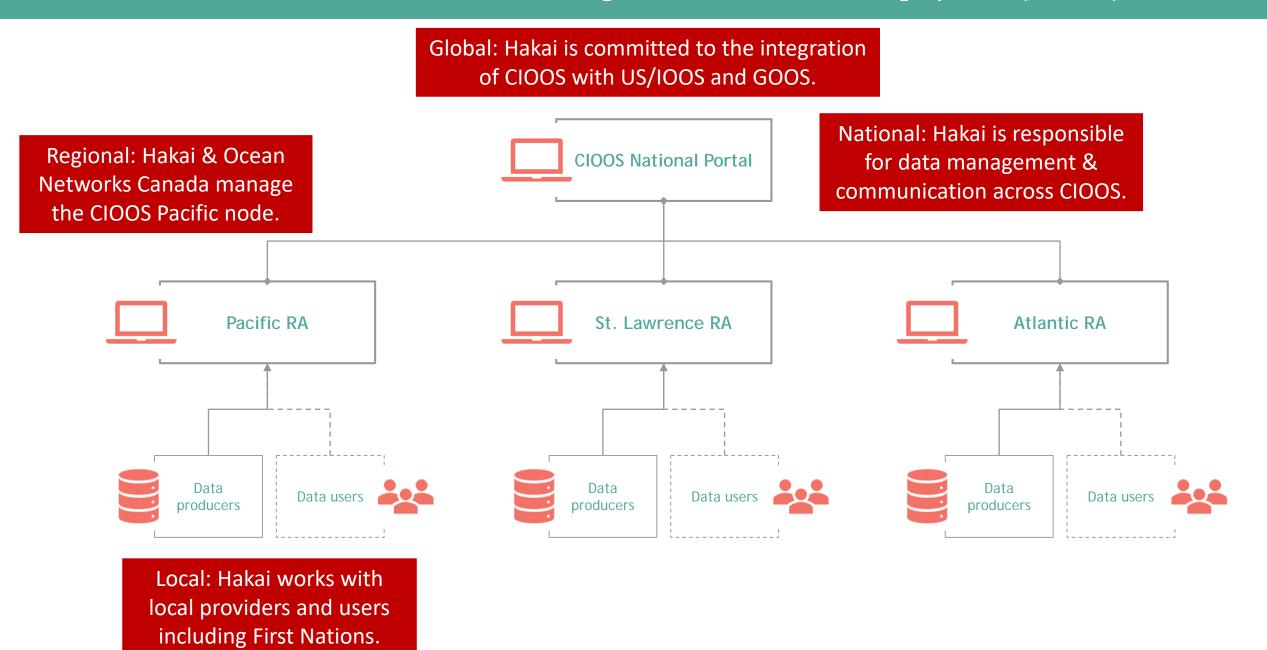
Hakai believed so strongly in international collaboration that we joined the regional affiliates of the US IOOS system—
Alaska (AOOS) and Pacific Northwest (NANOOS)—in a coastal alliance.

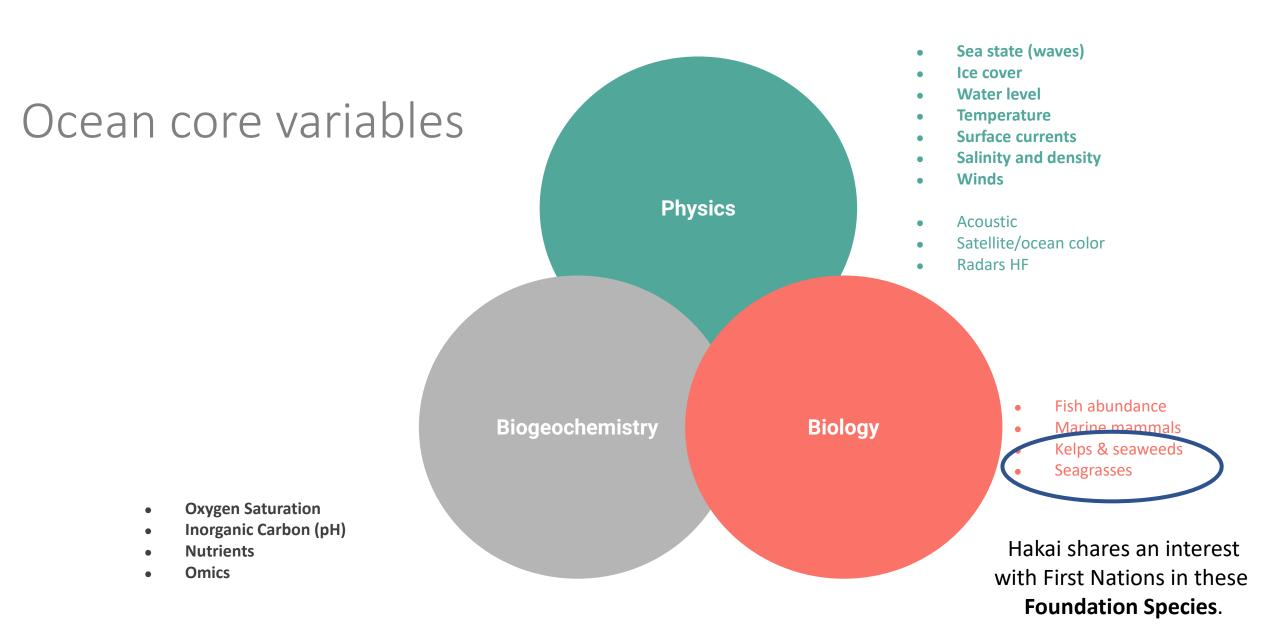







### Hakai's Role in the Canadian Integrated Ocean Observing System (CIOOS)

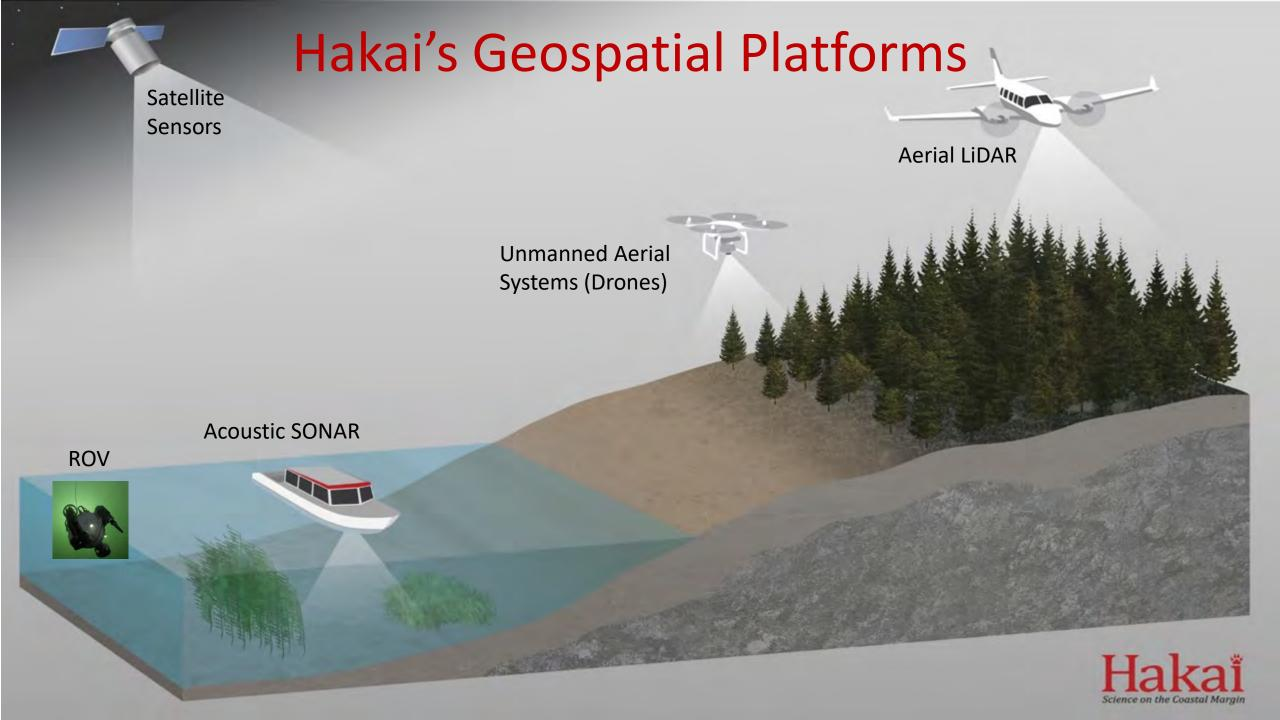




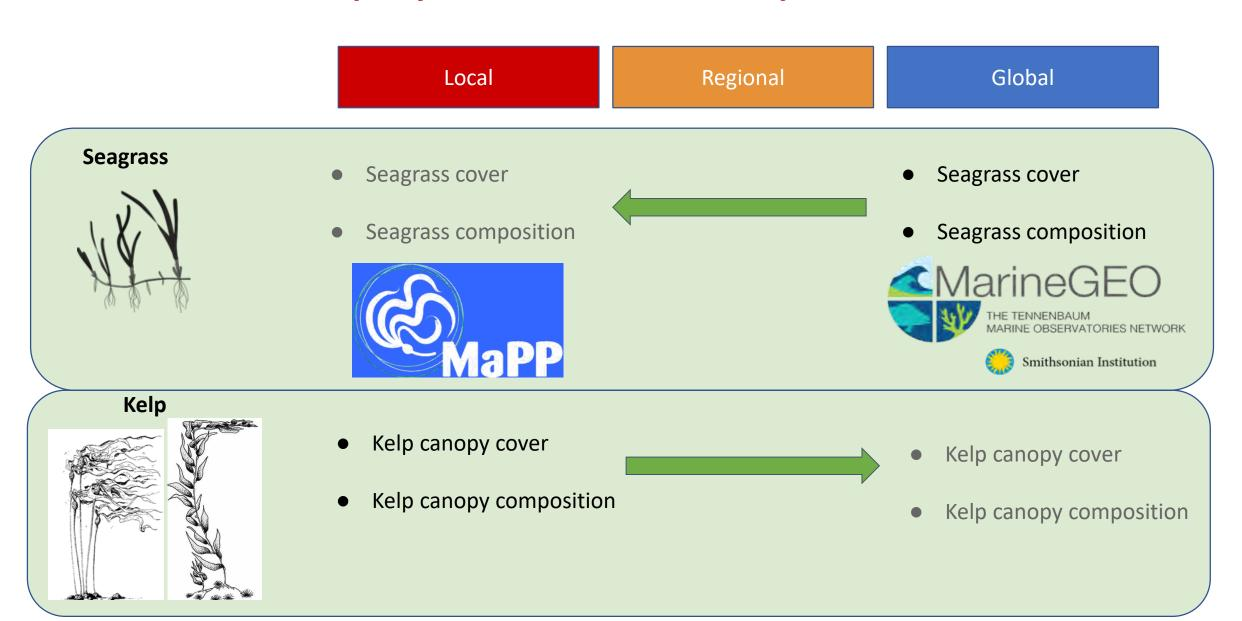


# Foundation Species: Seagrass





# Macrophyte EOV Development



# Macrophyte EOV Development: Data Collection

### **EOV** Cover Variables

**Seagrass Example** 

Shoot Density


Percent Cover

Areal cover





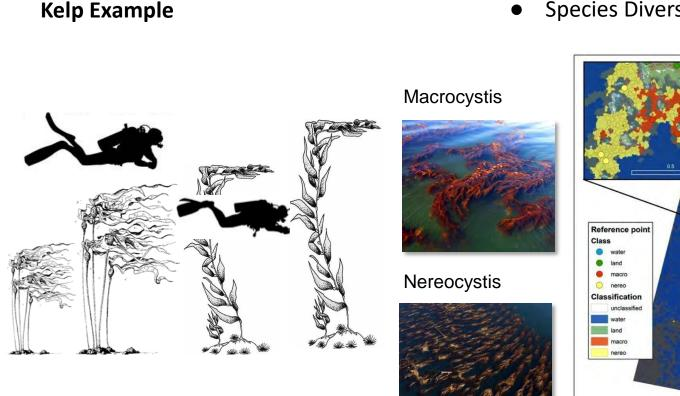


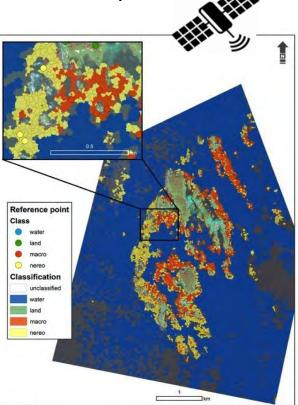


# Macrophyte EOV Development: Data Collection

### **EOV Composition Variables**

**Species Diversity** 





**Geospatial Technology** 

**Traits** 



**Community Diversity** 







# Our Challenge in Achieving Regional Scope

- How can we mobilize local knowledge and capabilities to serve local needs and fulfill our national and global responsibilities via CIOOS and GOOS?
- How can we collect data that meets the exacting standards required by GOOS?
- We need to recruit First Nations local experts.
- That requires knowledge transfer, close collaboration, and effective use of partner organizations like the Guardian Watchmen and MaPP.



### Marine Planning Partnership (MaPP):

- Collaboration between BC Provincial Government and 16 First Nations
  - 4 Sub-regional marine plans, supported by a Regional Action Framework
- Goals:
  - Integrity of marine ecosystems structure, function, resilience
  - Human well-being supported through social, economic, spiritual and cultural connections to marine ecosystems
  - Collaborative, effective, transparent integrated governance, and management and public engagement
  - Improved understanding of complex marine ecosystems and changing environments











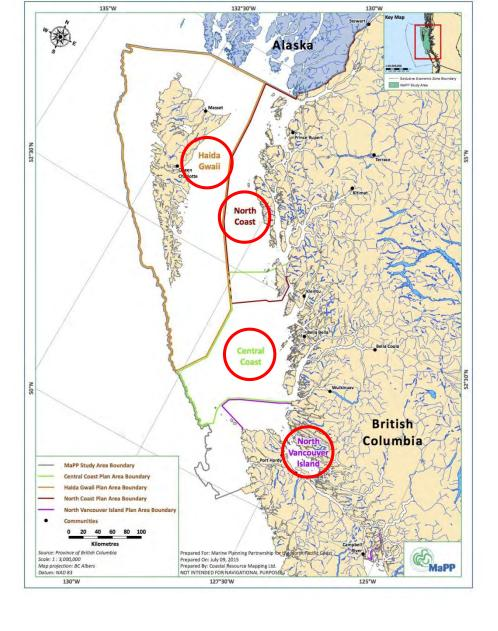















- Guardians are our partners for science on the North/Central Coast + Haida Gwaii.
- We have hosted the Guardians' annual meeting on Calvert Island, every year for the past decade. (40-50 attendees)

### Coastal Guardian Watchmen Support

#### ABOUT COASTAL GUARDIAN WATCHMEN

Coastal Guardian Watchmen play a critical role in all aspects of stewardship for Coastal First Nations – ensuring resources are sustainably managed, that rules and regulations are followed and that land and marine use agreements are implemented effectively.

They uphold and enforce traditional and contemporary Indigenous laws passed down over countless generations, and work together to monitor, protect and restore the cultural and natural resources of these coastal territories.





Guardian Watchmen Conference: Calvert Island Observatory



Guardian Watchmen Conference: Seaweed monitoring training

# The Challenges of Knowledge Transfer

North and Central Coast

Guardians and MaPP help bridge the gap between Hakai technical experts and communities.


















This Year:
Expanded Work
With Guardians
to the south.



#### The Week in Pictures:

Tuesday - Deep Time Archaeological work with Daryl (Hakai) sites 200m above sea level & Inlailawatash reviewing site visits for field season

Nanwakolas





Wednesday - Pre-trip safety planning with Sue (Hakai) & Kelp survey methodology with Rebecca (Prov) & Markus (EBM Coordinator)







Thursday - eDNA with Sue (Hakai), K'omoks Guardians collecting samples, & Bill (Prov) using instruments for fresh water stream data collection

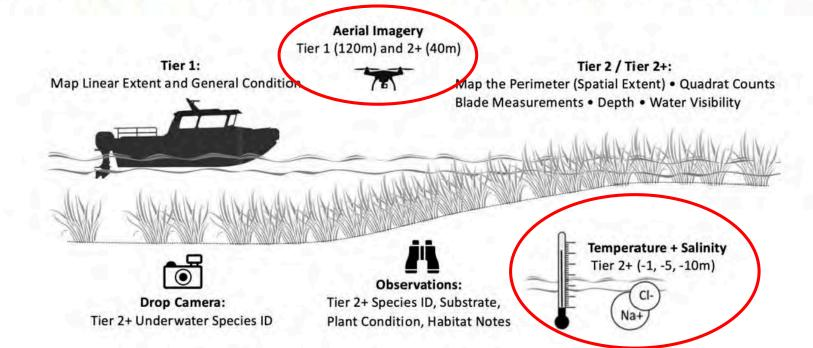






### Nanwakolas

Friday - Drone training with Hakai & Eel grass with Rebecca (Prov Biologist) & Markus (MaPP EBM Coordinator)









Tlowitisis First Nation: Seagrass: 550-Photo Low Tide Drone Survey of Estuary



Doing more with better and better satellites.

Landsat 8
30 meter pixels
4 spectral bands








WorldView-2
0.5 meter pixels
8 spectral bands

Luba Reshitnyk (Hakai)

### WorldView-2

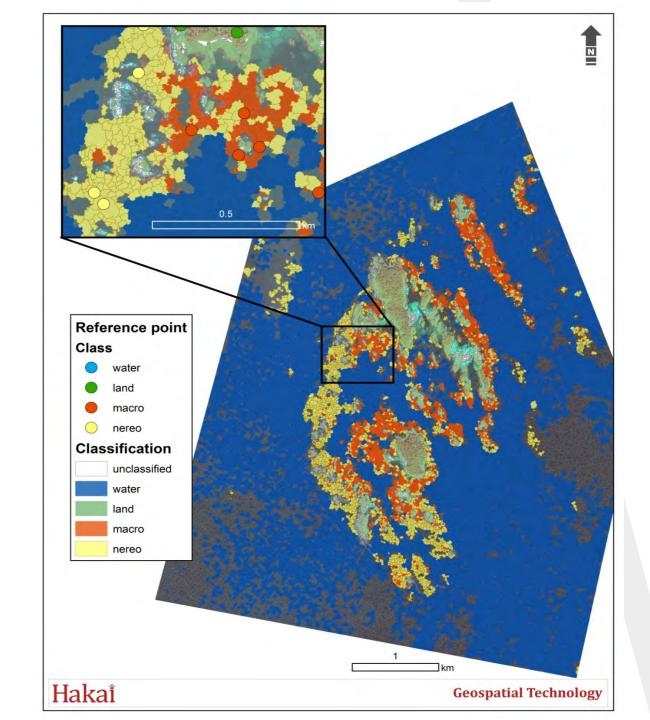
### Under favorable conditions:

- Can detect and map kelp from space at high resolution.
- Can distinguish between the different species.

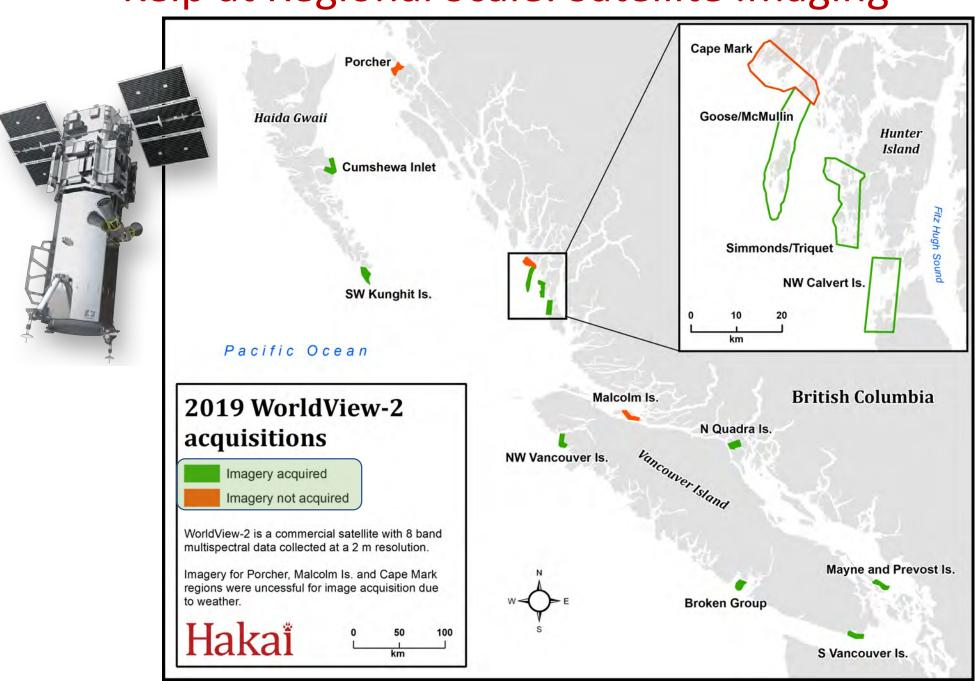


**Bull Kelp** 

- Potentially a very powerful method for regional mapping, but not a panacea.
- Sensitive to many factors: weather, tides, sea conditions, sun angle, etc.
- Must be coupled with local analysis and groundtruthing.

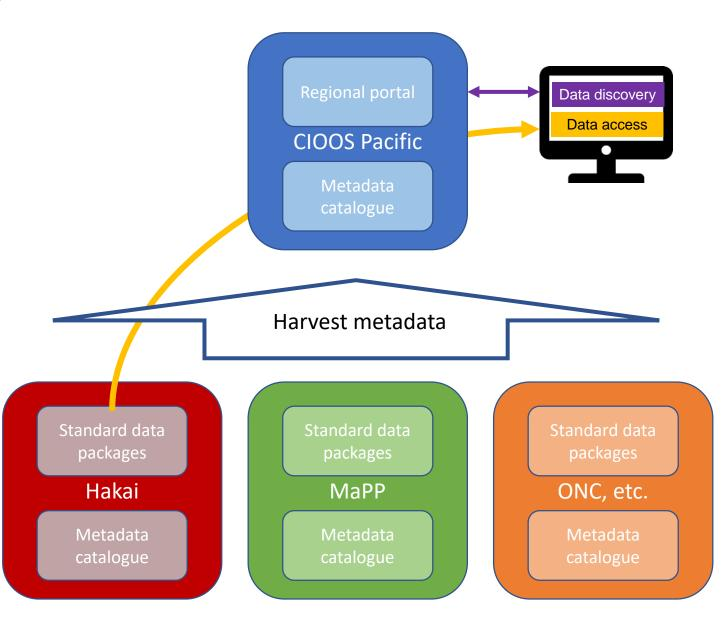


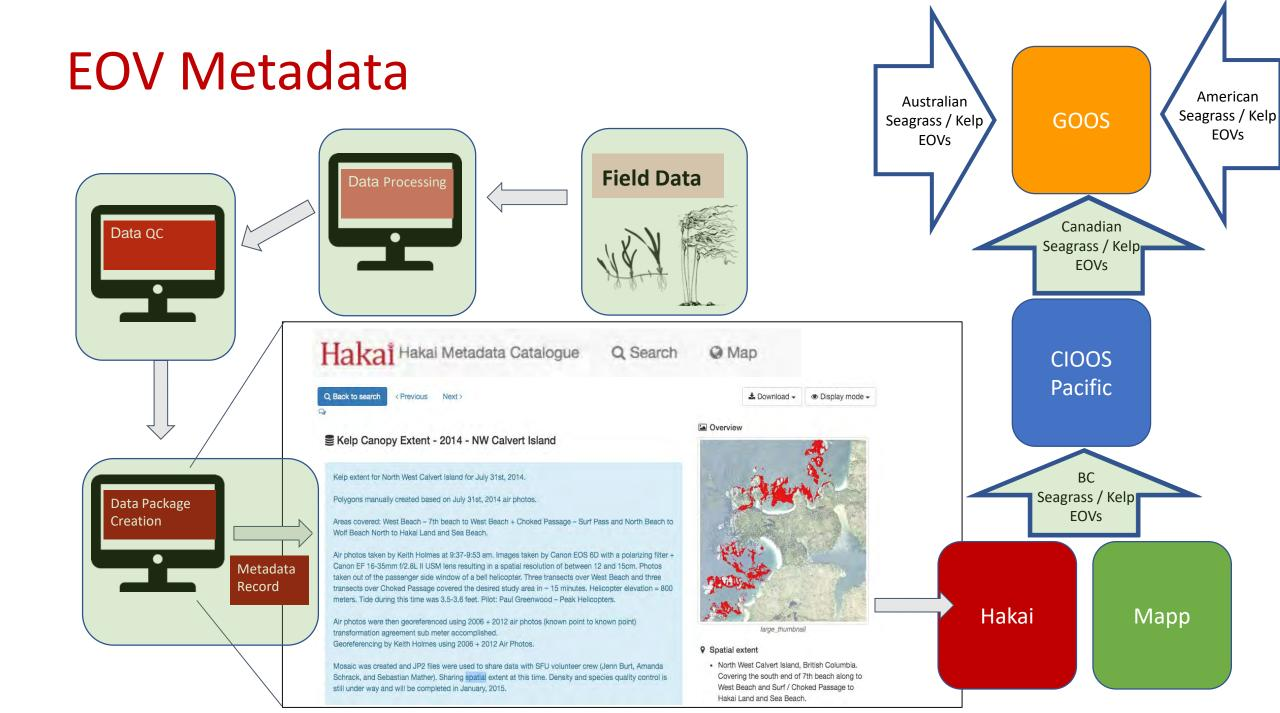
### Kelp at Regional Scale: Satellite Imaging



# CIOOS Data Management & Communication

- In general CIOOS nodes store metadata; data packages stay with local providers.
- CIOOS has standardized on CKAN as a metadata catalogue.
- Every data package has an associated ISO 19115 metadata record that complies with the CIOOS metadata profile.
- Metadata records are harvested from provider, to regional node, to national system.
- Data discovered via regional portal.
- Access to data gated/mediated by provider.
- Future EBOVs will comply fully with this model.
- Further, we would like to standardize as much as possible the methodologies, data packages, and data-specific metadata for EBOVs.
- As early adopters, we would be happy to work with other organizations to drive these emerging standards.







- VISION To be the most comprehensive gateway to the world's ocean biodiversity and biogeographic data and information required to address pressing coastal and world ocean concerns.
- MISSION To build and maintain a global alliance that collaborates with scientific communities to
  facilitate free and open access to, and application of, biodiversity and biogeographic data and
  information on marine life.

More than 20 OBIS nodes around the world connect 500 institutions from 56 countries. Collectively, they have provided over 45 million observations of nearly 120 000 marine species, from bacteria to whales, from the surface to 10 900 meters depth, and from the Tropics to the Poles. The datasets are integrated so you can search and map them all seamlessly by species name, higher taxonomic level, geographic area, depth, time and environmental parameters.

OBIS emanates from the Census of Marine Life (2000-2010) and was adopted as a project under IOC-UNESCO's International Oceanographic Data and Information (IODE) programme in 2009.

We recently completed a proof of concept, loading macrophyte data into OBIS.

### Other Repositories

- GBIF: Global Biodiversity Information Facility
- MBON: Marine Biodiversity Observation Network

### Other Key Partnerships

- Smithsonian MarineGEO: Marine Global Earth Observatory
- BOLD: Barcode of Life Database

# Acknowledging some of our research partners



Heiltsuk **Nation** 



Heiltsuk Integrated Resource Management (HIRMD)



Wuikinuxv **Nation** 











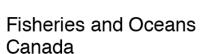












Pêches et Océans Canada







- Translating science and technology into field-based, community-engaged action
  - Acknowledging some of our community partners:



Heiltsuk



Heiltsuk Integrated
Resource Management
(HIRMD)



**QQS Projects Society** 



**Wuikinuxy Nation** 



Haida Nation



VIU

UNIVERSITY



Coastal First Nations



Coastal Guardian
Watchmen



**CCIRA** 



Nanwokolas



MaPP

Clida: Hassing Lawis



### Thank you!

**Field Participation** Richard Reid, Jordan Wilson, Carey, Mike Vegh, Robert Johnson

### **Hakai Collaborators**

Luba Reshitnyk, Keith Holmes, Will McInnes, Derek Heathfield, Brian Hunt, Jennifer Jackson, Wiley Evans, Ian Giesbrecht, Matt Lemay

### **Photo Credits**

Tristan Blaine, Derek Van Maanen, Angeleen Olson, Keith Holmes, Derek Heithfield