The invasion risk of invertebrate species associated with Japanese Tsunami Marine Debris in North America and Hawaii

#### Thomas W. Therriault<sup>1</sup>, Jocelyn C. Nelson<sup>2,1</sup>, James T. Carlton<sup>3</sup>, Michio Otani<sup>4</sup>, Danielle Scriven<sup>2</sup>, Gregory M. Ruiz<sup>5</sup>, and Cathryn Clarke Murray<sup>2,1</sup>



<sup>1</sup> Department of Fisheries & Oceans Canada
 <sup>2</sup> North Pacific Marine Science Organization (PICES)
 <sup>3</sup> Williams College - Mystic Seaport
 <sup>4</sup> Osaka Museum of Natural History
 <sup>5</sup> Smithsonian Environmental Research Center



# Why be Concerned?

- Non-native species can result in the loss of native biodiversity
- They also pose significant socio-economic risks, including significant risks to sustainable fisheries and aquaculture and human health
- Impacts may be exacerbated by climate change
- Globally, introductions continue
- But we need to understand the risks ...

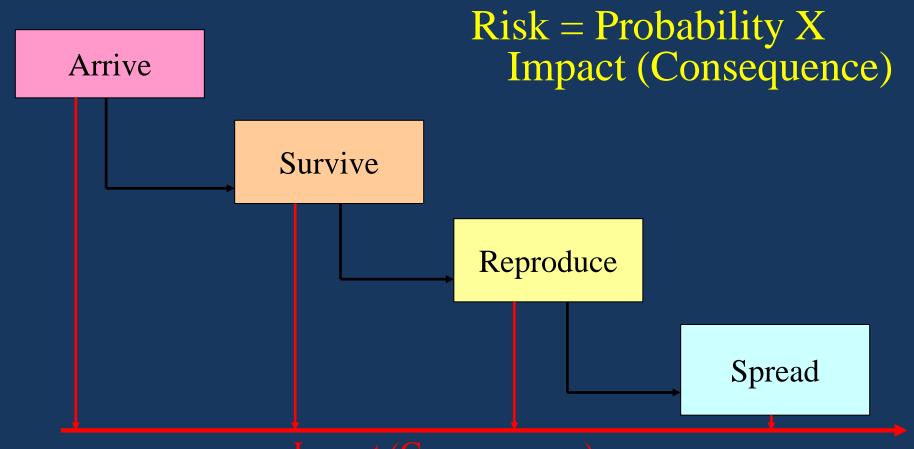


# Why risk assessments?

- Different species pose different risks to new ecosystems
- Screening Level Risk Assessment Tools can be applied quickly with available data (which may be limited)
- Score-based tools can prioritize species based on rank scores
- Prioritized species lists for monitoring
- Public species watch lists per ecoregion

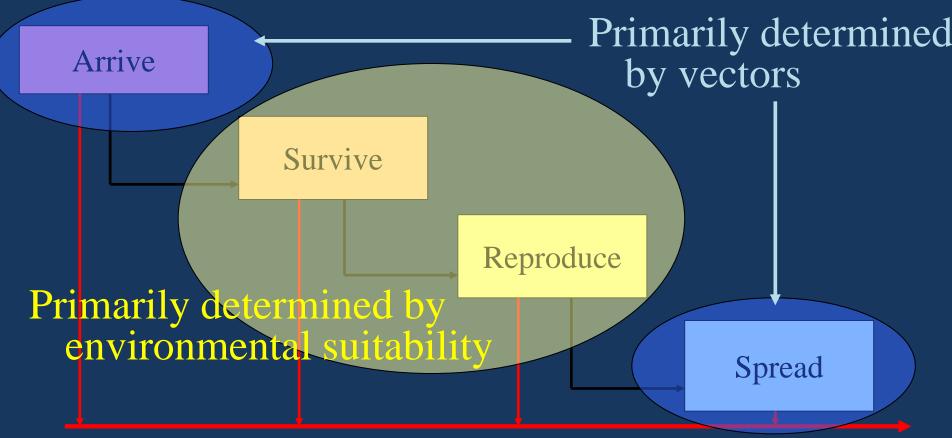


#### **The General Invasion Process**



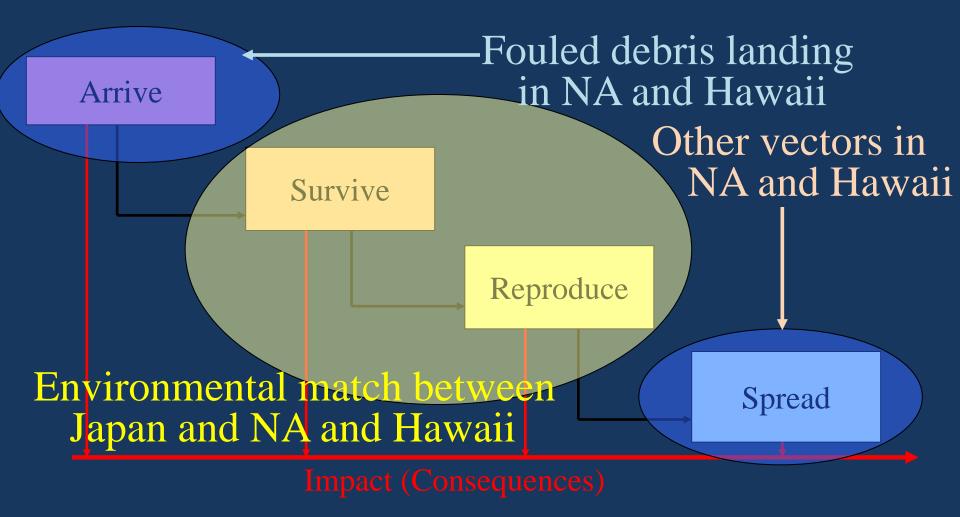
Impact (Consequences)

#### **The General Invasion Process**



Impact (Consequences)

#### So for Japanese Tsunami Debris



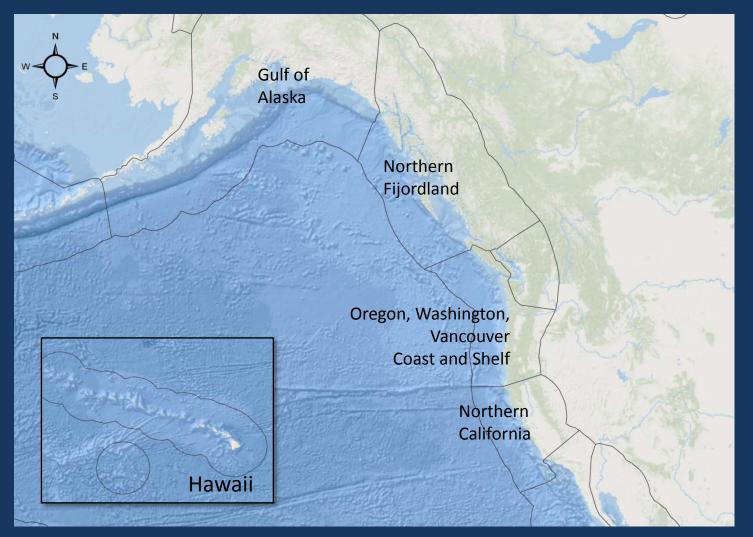
# Canadian Marine Invasive Screening Tool (CMIST)

- Screening tool that evaluates risk based on invasion likelihood and impacts
- 17 Questions scored from low (1) to high risk (3):
  - Present status in the area
  - Rate of introduction
  - Survival
  - Establishment
  - Spread
  - Impact
- Captures assessor uncertainty
- We applied to 132 invertebrates on debris



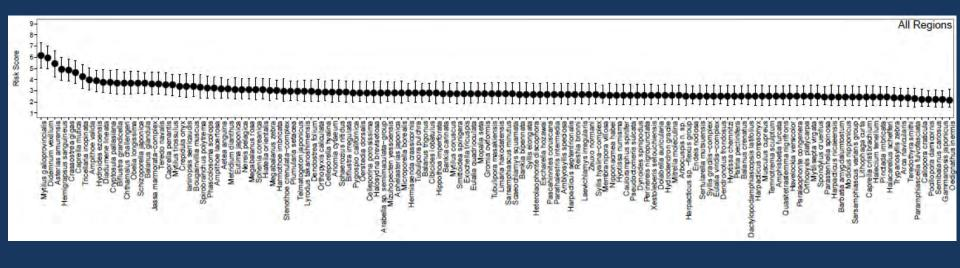
CSAS Science Advisory Report 2015/04 Drolet et al. (2016) Biological Invasions 18

## **Spatial Scale for Assessments**



Spalding et al. (2007) BioScience 57(7)

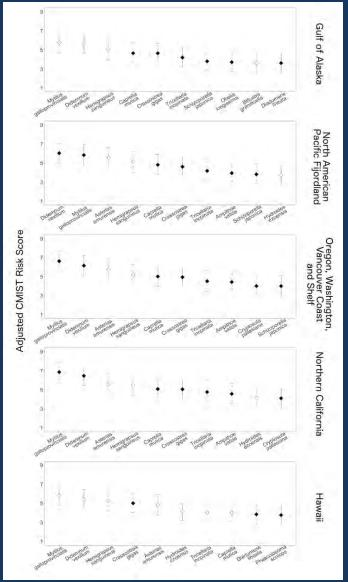
### CMIST Results – All Species and Regions





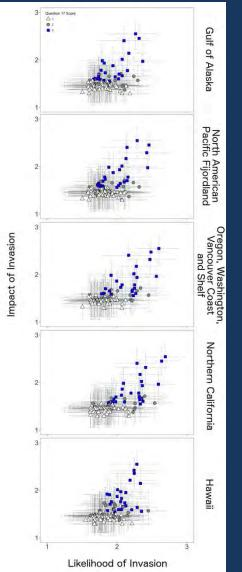


# CMIST Results – Top "10" by Region

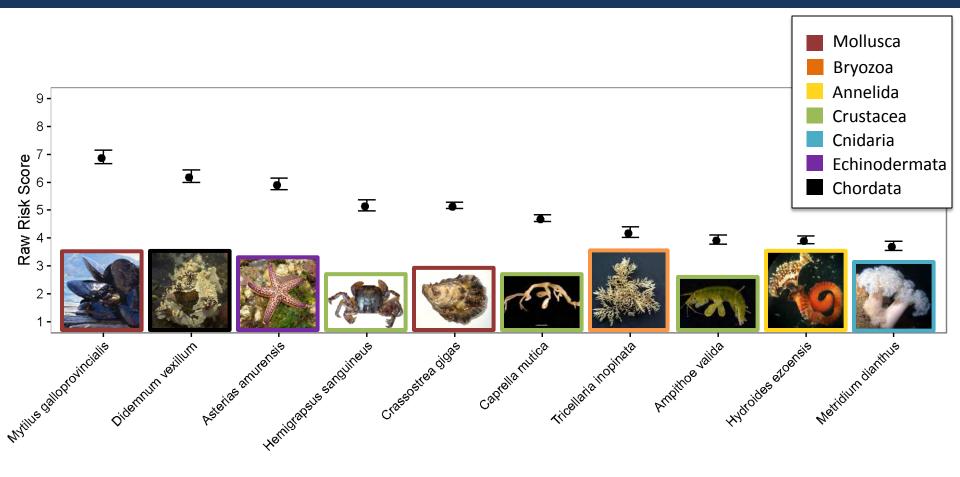


- Some species already present in several ecoregions (filled circles)
- Hawaii has seen very few of these species before
- Highest risk species change slightly among ecoregions
  - different environmental conditions
  - different invasion vectors

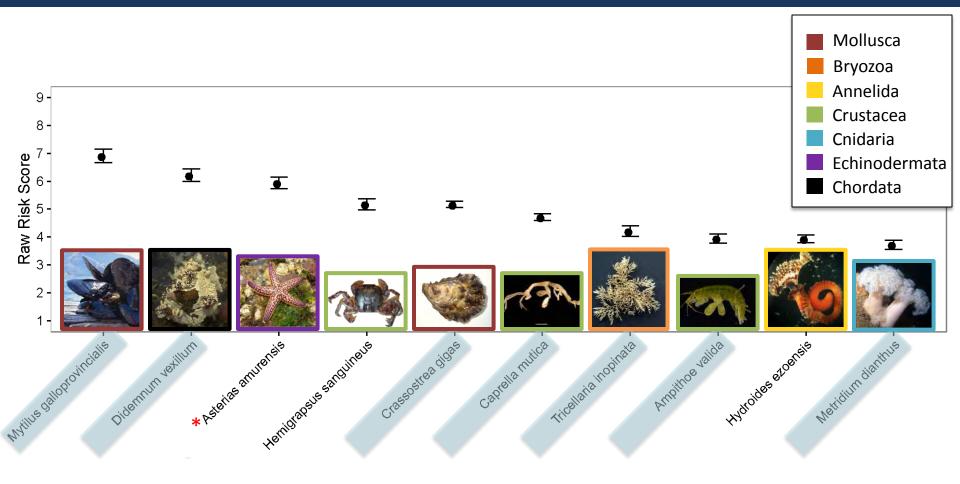
# CMIST Results – All Species by Region



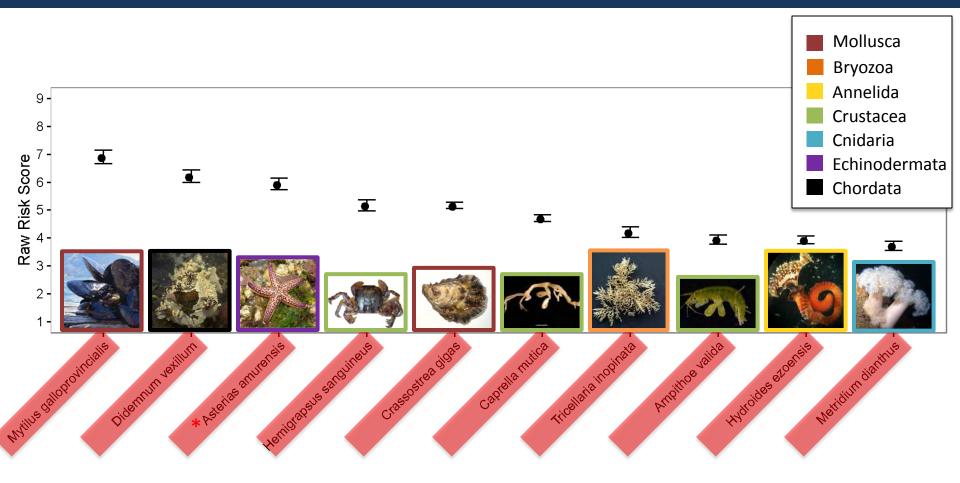
- Decomposing risk into its two main elements allows visualization of higher risk species
- Higher risk species are in the upper right of these panels



# Many of these are already present




# But all have a history of invasion






#### Mytilus galloprovincialis



#### Didemnum vexillum





#### \* Native to parts of Gulf of Alaska

# So still risky if already here?

#### YES

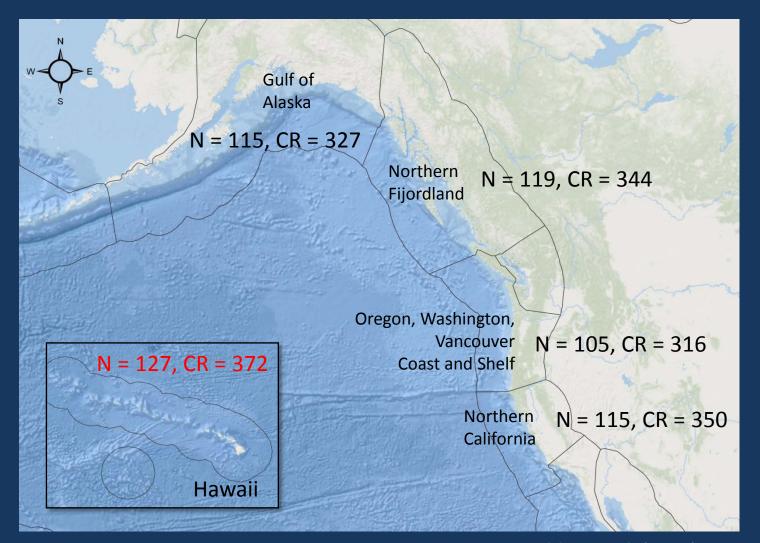
- New genetic material can increase invasiveness in NA/Hawaii
  - Greater impacts
  - Increased range

#### BUT

- Shows other vectors still important
- Invasions are complex



# **Risk by Ecoregion**



#### Spalding et al. (2007) BioScience 57(7)

#### **Data Uncertainties**

- Impact of invasion scoring was based on known impacts. Thus, species without known impacts, due to lack of previous invasion history or lack of study, were scored lower but they could still have impacts in new ecosystems.
- Of the almost 400 species encountered thus far, many not known from other invasion vectors like commercial shipping.



# Summary

- Risk assessments, via CMIST, allowed us to prioritize species for each assessed ecoregion
  - Results can inform monitoring and management options
- Although no NEW invasions have been attributed to tsunami debris, higher risk species were transported to NA/Hawaii on debris
- Continued monitoring is recommended due to invasion lag times
- Also are scoring algal species
  - Undaria pinnatifida is higher risk



# Acknowledgements

This research is funded by the Ministry of the Environment of Japan through the North Pacific Marine Science Organization (PICES)

Database researchers: Janson Wong and Reva Gillman CMIST scorers: Lauren Liggan







Is the species established in the assessment area?

[1] No

[2] Observed but not reported as established

[3] Yes

How frequently and in what numbers is the species expected to arrive into the assessment area?

[1] Infrequently in low numbers

[2] Frequently in low numbers or infrequently in high numbers

[3] Frequently in high numbers

How much of the assessment area offers suitable habitat for the species?[

1] Negligible proportion of the assessment area

[2] Moderate proportion of the assessment area

[3] Most of the assessment area

How much of the assessment area offers suitable environmental conditions for the species to survive?

[1] Negligible proportion of the assessment area

[2] Moderate proportion of the assessment area

[3] Most of the assessment area

Are the species' reproductive requirements available in the assessment area?

- [1] Almost never
- [2] Sometimes
- [3] Almost always

To what extent could natural control agents slow the species' population growth in the assessment area?

- [1] Likely to severely restrict population growth
- [2] Could slow population growth
- [3] Unlikely to slow population growth

What is the range of the species' potential natural dispersal in the assessment area? [1] Very limited range

- [1] Very miniteu range
- [2] Moderate range
- [3] Wide range

What is the range of the species' potential dispersal in the assessment area from anthropogenic mechanisms?
[1] Very limited range
[2] Moderate range
[3] Wide range

What level of impact could the species have on population growth of other species in the assessment area?

[1] Low or no impact

- [2] High impact in few areas or moderate impact in many areas
- [3] High impact in many areas

What level of impact could the species have on communities in the assessment area?
[1] Low or no impact
[2] High impact in few areas or moderate impact in many areas
[3] High impact in many areas

What level of impact could the species have on habitat in the assessment area?[1] Low or no impact[2] High impact in few areas or moderate impact in many areas[3] High impact in many areas

What level of impact could the species have on ecosystem function in the assessment area?

[1] Low or no impact

[2] High impact in few areas or moderate impact in many areas

[3] High impact in many areas

What level of impact could the species' associated diseases, parasites, or travellers have on other species in the assessment area?

[1] Low or no impact

[2] High impact in few areas or moderate impact in many areas

[3] High impact in many areas

What level of genetic impact could the species have on other species in the assessment area?

[1] Low or no impact

[2] High impact in few areas or moderate impact in many areas

[3] High impact in many areas

What level of impact could the species have on at-risk or depleted species in the assessment area?
[1] Low or no impact
[2] High impact in few areas or moderate impact in many areas
[3] High impact in many areas

What level of impact could the species have on aquaculture and commercially fished species in the assessment area?

[1] Low or no impact

[2] High impact in few areas or moderate impact in many areas

[3] High impact in many areas

Is the species known or generally considered to be invasive anywhere in the world? [1] No

[2] No, but is noted outside of its native range

[3] Yes (noted as invasive, or noted outside of native range with impacts)